

San Diego Regional Briefing

I-5 South Realignment Communications Plan







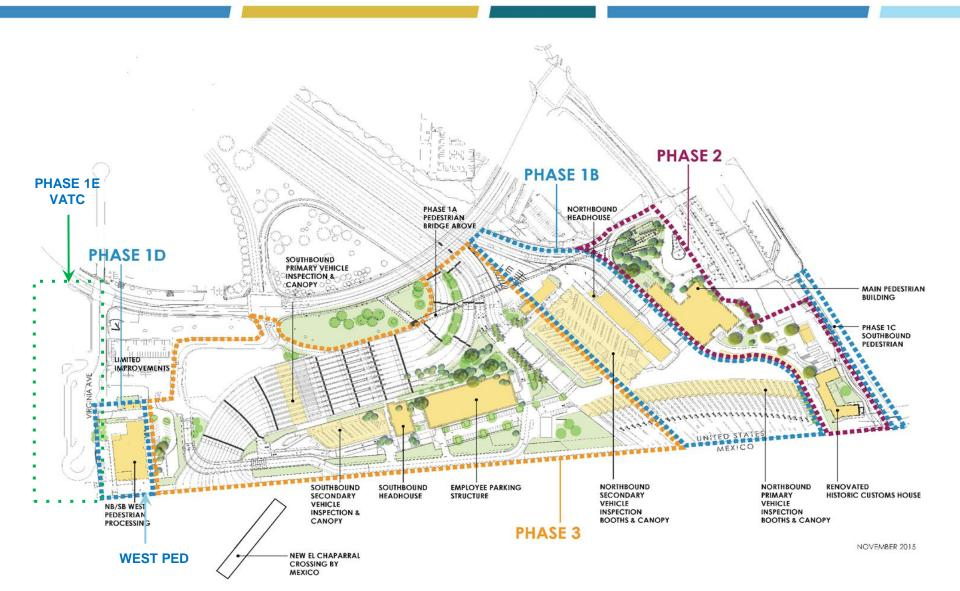








Project Overview



Phase II Project

Project includes:

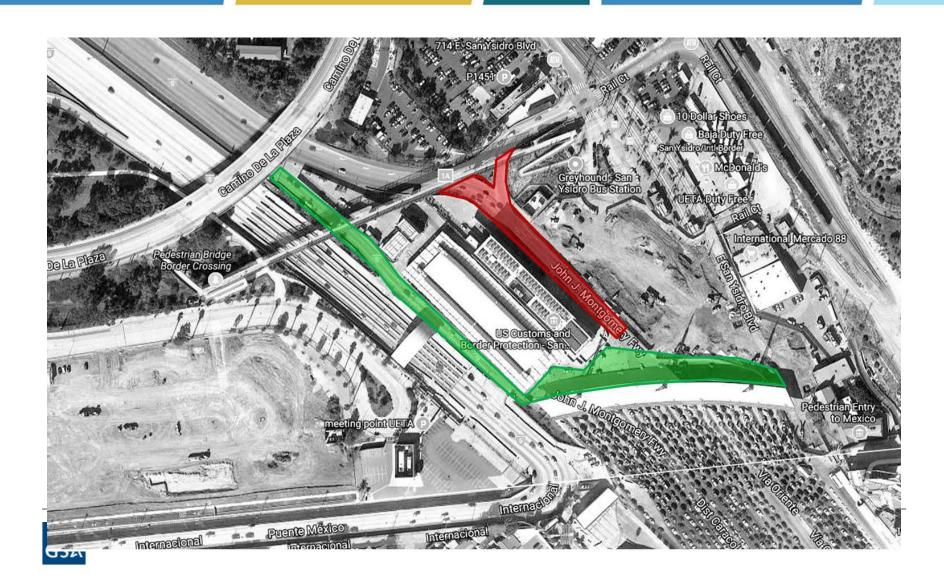
- 22 Iane Pedestrian and Administration Building
- Renovation of the Historic Customs House
- Pedestrian Plaza

Planned Impacts:

- Four daily 12 hour closures of the eastern most access lanes: 4:00 PM to 4:00 AM
- September 12th to September 16th.
- Nightly closures of the eastern access lanes from 10:00 PM to 4:00 AM 9/18/17 through 12/29/17.



San Ysidro Phase 2 Skybridge Installation Lane Closures



I-5 South Realignment Project

- Project includes:
 - 7 construction stages
 - Lane tapering on southbound I-805 & I-5 freeways
 - One complete weekend lane closure (57 hours)
 - Reduction to 3 southbound I-5 lanes for 8 9 weeks
- Duration: September 2017 June 2019


I-5 South Realignment Highlights

I-5 S closure at SYLPOE - 57 Hours

- Saturday (3 AM) to Monday (12 PM) complete southbound roadway closure; removal of southbound POV inspection canopy. SB POVs advised to use Otay Mesa LPOE
- Stage 2 1 Week
 - Removal of cast in place lane barriers
- Stage 3A & 3B 2 Weeks
 - Removal of cast in place lane barriers
- Stage 4 8 to 9 Weeks
 - SB POV lanes tapered down to 3 lanes

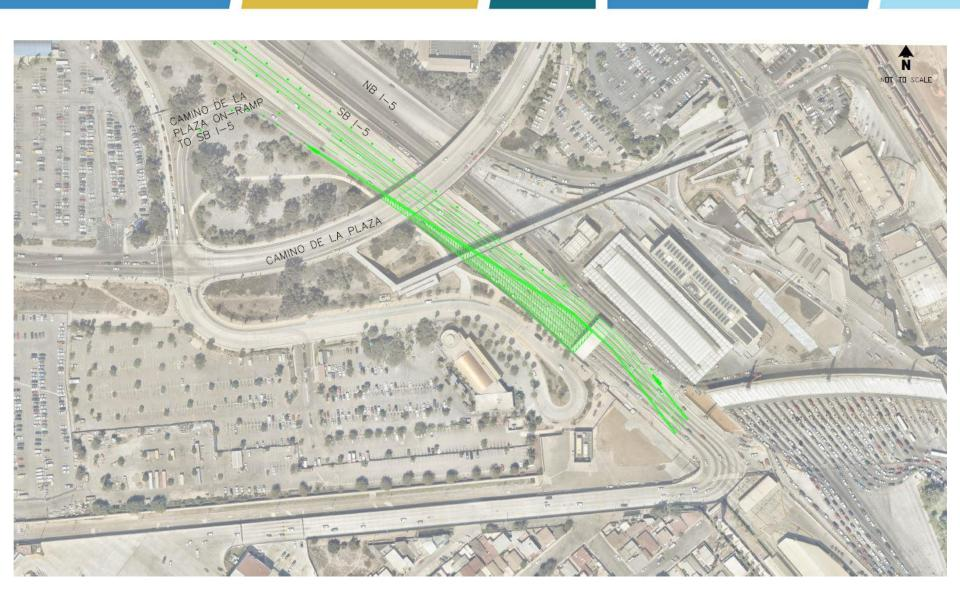


Stages 1, 2, 3A, and 3B Overview





Stage 4 Overview



I-5 South Realignment Highlights

Stage 5 - 18 Months

- Temporary I-5 South realignment and curve are complete and open to the public
- Number of SB POV lanes increases to four
- Stage 6 1 Month
 - Connection to permanent I-5 South realignment
- Stage 7 1 Month
 - New I-5 South connection to permanent infrastructure becomes operational

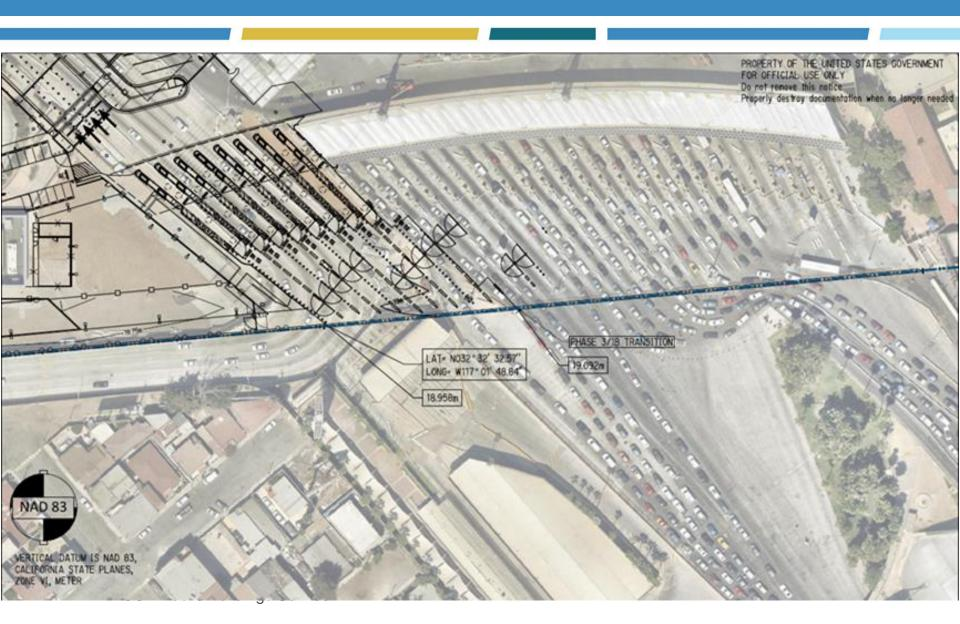
Stage 5 Overview



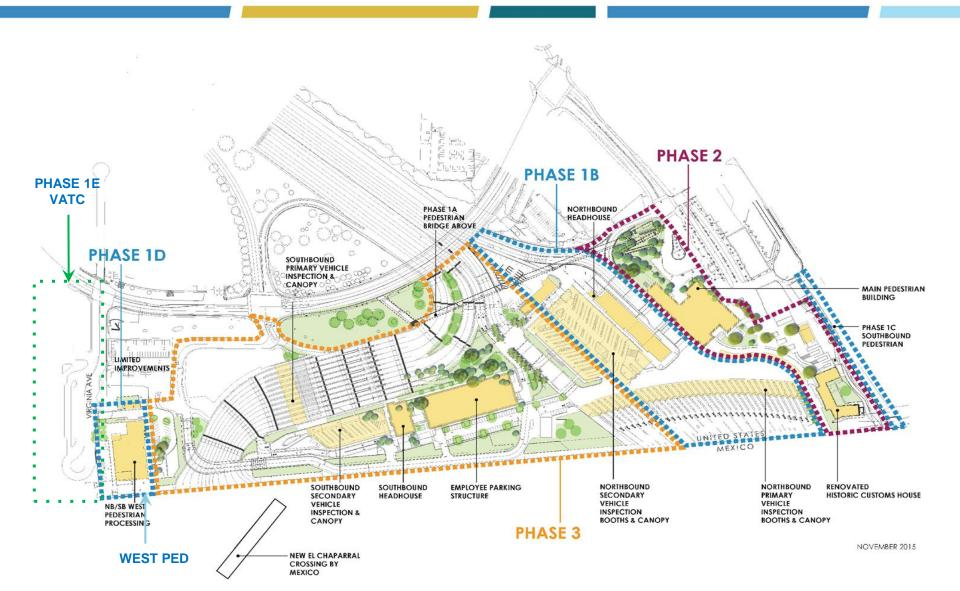
Stage 5 Overview



Project Overview - Additional POV Lanes



Stage 6 and 7 Overview



Critical Communication Elements

Project Benefits:

- Softens curve to El Chaparral
- Expands southbound lanes from 5 to 10
- Facilitates construction of 8 new additional NB
 POV inspection lanes and 15 inspection booths
- Improved infrastructure and southbound throughput to 19 lanes at El Chaparral

U.S. Communication Partners

- U.S. General Services Administration
- U.S. Customs & Border Protection
- U.S. Department of State / U.S. Consulate in Tijuana
- County of San Diego
- City of San Diego
- City of Chula Vista
- National City
- City of Imperial Beach
- California Department of Transportation (Caltrans)
- San Diego Association of Governments (SANDAG)
- San Diego Metropolitan Transit System (MTS)



Mexican Communication Partners

- Secretaria de Relaciones Exteriores (SRE)
- Consulado General de México en San Diego
- Secretaria de Comunicaciones y Transportes (SCT)
- Instituto de Administración y Avalúos de Bienes Nacionales (INDAABIN)
- Servicio de Administración Tributaria (SAT)
- Instituto Nacional de Migración (INAMI)
- State of Baja California
- City of Tijuana

Communication Channels

- Press Releases
- Media Advisories
- Traffic Advisories
- Fact Sheets
- Stakeholder and Community Meetings
- Social Media Newsfeed Updates
- Respective Agency Websites
- Signage and Posters
- Paid Ads

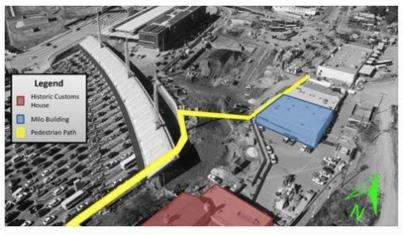
Stakeholder Outreach

- SANDAG Borders Committee Meeting June 23, 2017
- Law Enforcement & Emergency Services July 11, 2017
- Congressional Delegation Briefing July 13, 2017
- San Ysidro Chamber of Commerce & South Bay Economic Development Council - July 17, 2017
- San Diego Regional Chamber of Commerce July 18, 2017
- SMART Border Coalition July 24, 2017
- Otay Mesa Chamber of Commerce July 25, 2017
- SANDAG Borders Committee July 28, 2017
- South County EDC August 1, 2017
- City of Tijuana August 8, 2017
- Border Transportation Council August 8, 2017
- SECTURE August 24, 2017
- Press Briefing & Tour September 7, 2017
- DEITAC September 14, 2017



Social Media Collaboration Examples







Stakeholder Outreach Examples

GSA

U.S. General Services Administration Pacific Rim Region in ♥ San Ysidro, California.

December 12, 2013 - @

On Tuesday, GSA briefed stakeholders at the Community Representatives Committee meeting in San Ysidro. Special thanks to Casa Familiar for allowing us to use their space at "The Front".





What Can You Do?

 Only the southbound SR-805 & I-5 roadways (below S/R 905) are affected by the roadway closure.

 If your plans include travel to Mexico by car the weekend of 9/23 – 9/25, expect delays at the Mesa de Otay LPOE.

Consider Transit and Ped Crossing.



What Can You Do?

 Northbound traffic and pedestrian processing unaffected by the closure

Stay Local – Play Local.

Public Transportation (trolley & buses)
 will be operating additional hours.



WEB PAGE

www.gsa.gov/5realign



Questions?

Anthony Kleppe

Land Ports of Entry Program Manager anthony.kleppe@gsa.gov

Javier Fernandez

Land Ports of Entry Communications Specialist javier.fernandez@gsa.gov

Andra Higgs

Regional Public Affairs Officer andra.higgs@gsa.gov

Rich Fallejo

Project Manager richard.fallejo@gsa.gov

Ramon Riesgo

Southern Border Projects Director ramon.riesgo@gsa.gov

